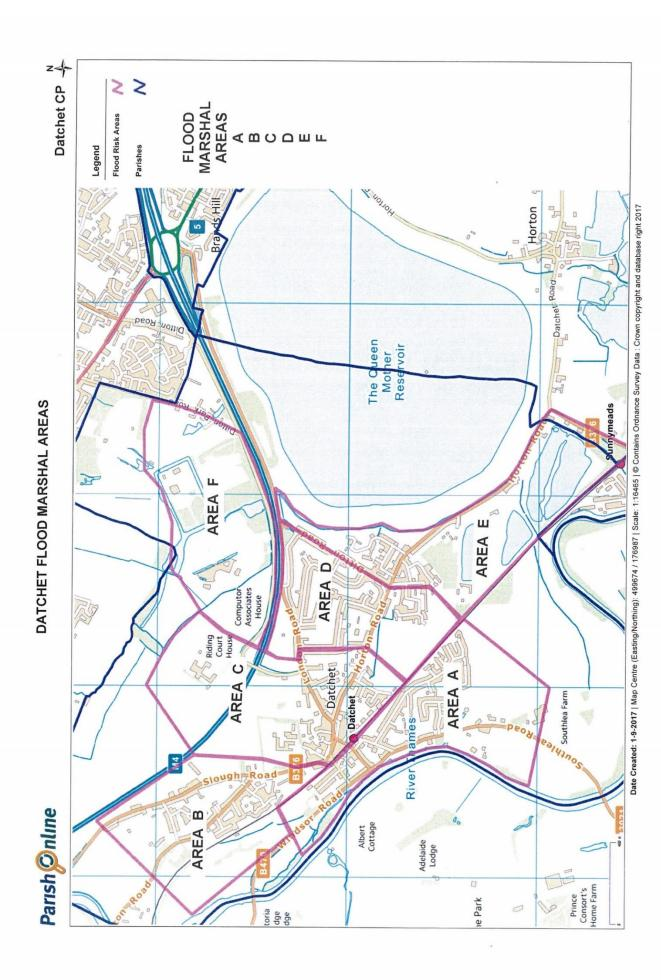
## 2. A - Locations at risk of flooding

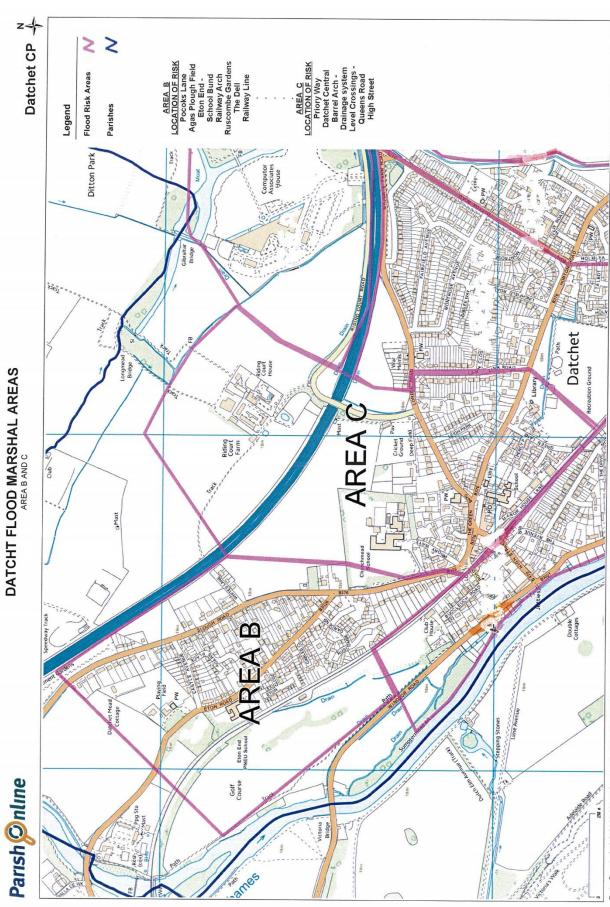
The village has been divided into 6 'At Risk' areas, each of which has an allocated Flood Marshal.

Find out which area you are in from the following table and maps and make a note of this.

If in doubt call the Parish Office on 01753 773499 who can advise you, and in times of flood let you know who your Flood Marshal is.

Areas	Location of risk
Area A	'Poplars', Southlea Road 'Elmcroft' Water Inlet, Thames Water Works Golf Course Rail/Golf Course boundary behind club house
Area B	Pococks Lane / Agars Plough Field Eton End School Bund / Railway Arch Ruscombe Gardens / The Dell /Railway Line
Area C	Priory Way Datchet Central / Barrel Arch Drainage System Level crossing Queens Road & High Street
Area D	Recreation Ground Ditch and Branches into Holmlea Road Cobb Close New Road, Culvert / Ditch link to Datchet Common Brook
Area E	Drainage in Horton Road Culvert beneath Rail Line Datchet Common Brook Liquid Leisure Lake Mill Place Caravan Site
Area F	Riding Court Road Gravel works Computer Associates



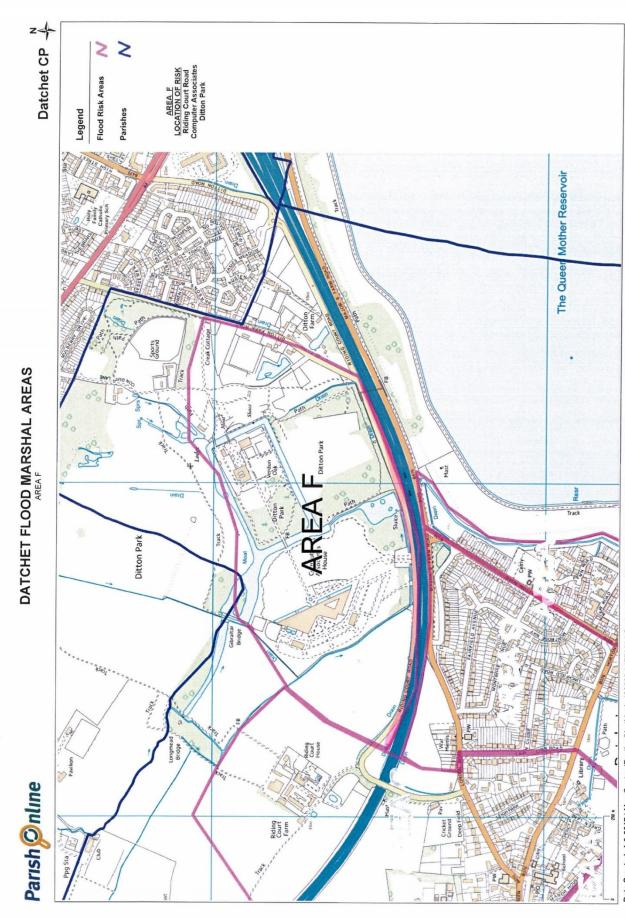


Date Created: 1-9-2017 | Map Centre (Easting/Northing): 498737 / 177508 | Scale: 1:9585 | © Crown copyright and database right. All rights reserved (0100052470) 2017 © Contains Ordnance Survey Data: Crown copyright and database right 2017

Datchet CP ♣ > AREA A
LOCATION OF RISK
Poplars Southlea Road
Elmeroft
Water Inlet Thames Water Works
Golf Course
Rai & Golf Course
Rai & Golf Course AREA D
LOCATION OF RISK
Recreation Ground Holiniea Road
Cobb Close
New Road
Culvert link - Datchet
Common Brook AREA E
LOCATION OF RISK
Horton Road Drainage
Culvert under railway
Common Brook
Liquid Leisure Lakes
Mill Place
Caravan Site Flood Risk Areas Legend Parishes Mast DATCHET FLOOD MARSHAL AREAS

AREAS A, D AND E AREAD Mill Place (Caravan Site) Datchet Cricket Southlea Parish Online

Date Created: 1-9-2017 | Map Centre (Easting/Northing): 499174 / 176642 | Scale: 1:9585 | © Crown copyright and database right. All rights reserved (0100052470) 2017 © Contains Ordnance Survey Data: Crown copyright and database right 2017



Date Created: 1-9-2017 | Map Centre (Easting/Northing): 499869 / 177620 | Scale: 1:9585 | © Crown copyright and database right. All rights reserved (0100052470) 2017 © Contains Ordnance Survey Data: Crown copyright and database right 2017